A couple of trail tips:

Endless trail alternatives can be created along the Gästrikeleden Trail with the assistance of other trails and roads. Here are two suggestions:

Kungshögsslingan, 16 km

This is an excellent day trip passing through undulating forested landscapes in the southwest part of Gästrikland. You will also pass a number of shielings (mountain pasture huts). Kungshögshällarnas Nature Reserve consists of beautiful areas of bedrock and primeval pine forest. There is also a lookout tower. The circuit also passes the Bårhällarna area with its curious stone sculptures.

A good starting and finishing point for trails is Ulvkisbosjön Lake.



Stone sculptures at Bårhällarna

Kratte Masugn

At Kratte Masugn (masugn = blast furnace) are prepared nature trails and smaller forestry roads giving the opportunity to create many different walking trails in an old and very interesting ironworks environment with many remnants remaining of the ironworks era.



The chapel at Kratte Masugn

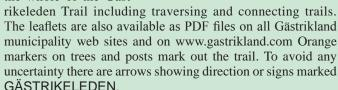
Welcome to the Gästrikeleden Trail!

Gästrikeleden will take you on a journey around Gästrikland's countryside and cultural history. Along the southern part of the area is the rich nature of Dalaävlen River with both nature reserves and the Färnebofjärden National Park. Along the whole trail are examples of iron production and its importance to this part

of the country. The term Iron Country Gästrikland (Järnnriket Gästrikland) is truly evident here.

Walking through this beautiful countryside gives a number of positive effects. Along the Gästrikeleden Trail you will experience interesting and relaxing encounters with both nature and cultural environments while at the same time getting some great exercise.

This leaflet is one of a series of four covering the whole of the Gäst-



<u>Map tips:</u> The leisure time map "Fritidskarta Gästrikland", produced in a co-operation between the Gästrikland municipalities, covers the whole trail. Scale 1:90 000.

Another alternative is to print out maps from the Internet. Under "Kartor" (Maps) on www.eniro.se you can easily choose which part of the trail you want to print out.

Contact:

Gävle Municipality
Culture & Recreation
026-17 80 00

0290-290 00 Sandviken Municipa

Hofors Municipality

Ockelbo Municipality 0297-555 00


Sandviken Municipality Culture & Recreation 026-24 00 00 Production: Aquavision AB

GASTRIKELEDEN

Gästrikland Turism 026-66 00 26 www.gastrikland.com



270 km of marked walking trails around Gästrikland + traversing and connecting trails



1. Hemlingby, (Gävle) - Gysinge, (Sandviken,

2. GYSINGE - HOFORS

(Sandviken)

3. Hofors - Rönnåsen, *(Ockelbo*

4. Rönnåsen, *(Ockelbo) -* Hemlingby, *(Gävle)*



GYSINGE - HOFORS

1. In **Gysinge** is a unique and well preserved industrial environment with origins from the 1600s. Today, the old stable buildings at the works incorporate the Färnebofjärden Nature Centre (Färnebofjärden Naturum). Information is available here about the Dalävlen area's nature in general and about the Färnebofjärden National Park in particular. West of Gysinge is a new section of the Gästrikeleden Trail running close to the river and within the national park.

2. Koversta Old Heritage Village

(Koversta gammelby) is a uniquely preserved small village first recorded in 1362. The village is owned and run by the association Föreningen för Hembygdsvård i Österfärnebo (Association for Homesteads in Österfärnebo). Cottages are open to visitors during the summer with refreshments for purchase at Mel-

3. Kungshögsleden Trail takes you to Kungshögshällarna. The tower at the top offers fantastic views over the forest landscape.

4. Sjöängen at **Ulvkisbosjön Lake** is an interesting area of flora with junipers and wet meadows around the streams traversing the area. At certain times of the year there are different species of orchid to be seen.

5. At this point the trail passes through the relics of the

Rest cabin
Rest area
Lookout point
Connecting trail
Actual trail stage
Other stages
Nature reserve

langården.

Oppsjö Bruk Works. The 1670s saw manufacturing of sheet metal at the forge here. The trail also passes beautiful bathing areas at Oppsjön Lake. Bruksleden Trail connects to the Gästrikeleden Trail just south of Oppsjön Lake.

Kratte Masugn

Kalvsnäs

10

Kratte masugn

Where the forge in

Oppsjö Lake was once

situated

8

Hästbo Österhästbo

6. Gjusberget Mountain offers magnificent views. Right alongside is the Köpmanmossen Nature Reserve.
7. On the beach at Stillaren the Storlinden (small-leaved lime tree) is still standing. It is over 200 years old.
8. The slagheaps tell of the time when Skommarhyttan was one of the finest

9. Bodåsdalen Valley is 10 kilometres long. The valley is the route of many migratory birds in the autumn.

foundries in the area. The remains of the blast furnace can still be seen.

stilla

Västanhede

10. Kratte Masugn was a blast furnace constructed during the 1670s. There are a number of nature trails here with many things to see. Today, Kratte Masugn is a conference centre.

11. At **Gropbacka** are many relics of the iron ore and lime quarrying era. There is also the cottage of Skommarhyttan poet



Skommarhyttan Foundry

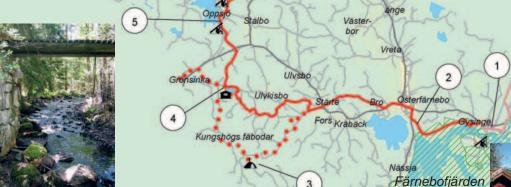
and writer Erik Axel Karlfeldt. Gropbacka was originally a soldiers' quarters.

12. Knivåsberget Mountain is 250 metres above sea level with magnificent views over the Norrland terrain and Oxaögat Lake.

13. The forge at **Stenshyttan** ceased production in the 1850s. Remnants from the iron production remain along the stream from Dammsjön Lake.

Mational Park

14. The top of **Fjällberget Mountain** lies just over the coastline's highest level. IK Sport has their club premises here. Silver was mined in the mountain in the 1800s.



Storlinden at Stillbo



Koversta Old Heritage Village

0 2,5 5 10 15 kilometres